

Dial Before You Dig (DBYD) Location Information

Transport Sydney Trains 477 Pitt Street Sydney, NSW, 2000

To:

Not Supplied - Mx Karst Yonder

39a Henderson Rd

Eveleigh NSW 2015

This is an AFFECTED Response-Please get in contact with Sydney Trains before any work

including pot hole is undertaken using email: DBYD-Stage2works@transport.nsw.gov.au

Enquiry Details			
Utility ID	30205 - Central		
Sequence Number	98549657		
Job Number	19685934		
Enquiry Date	10/06/2020 19:55		
Response	AFFECTED		
Address	Lang Rd Centennial Park		
Location in Road	CarriageWay,Footpath,Nature Strip		
Activity	Planning & Design		

Enquirer Details				
Customer ID	1742392			
Contact	Mx Karst Yonder			
Company	Not Supplied			
Email	ratter@sdf.org			
Phone	0420 019 990	Mobile	Not Supplied	



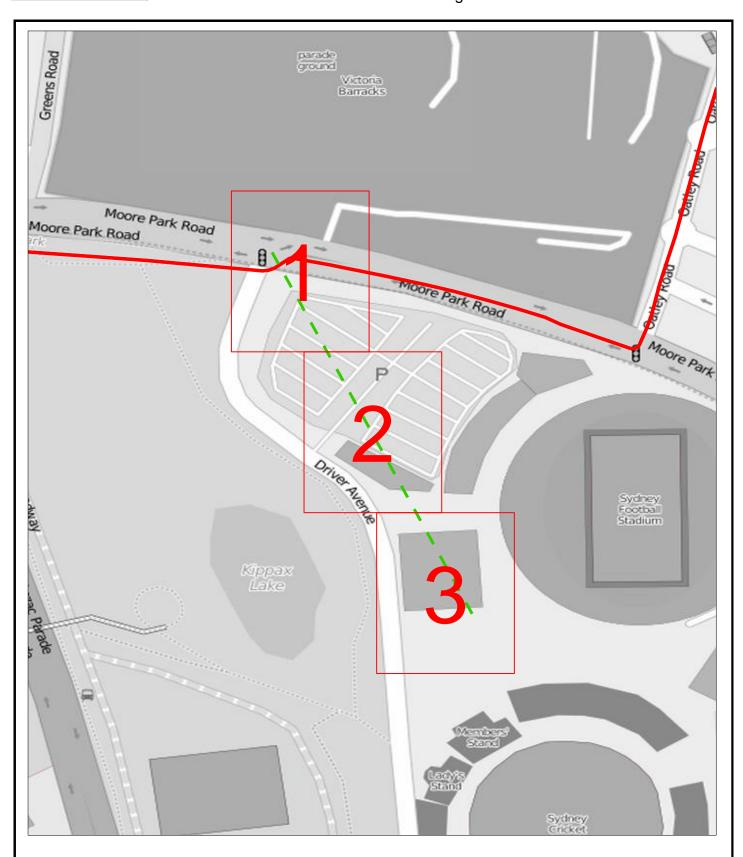




Overview Map

Sequence No: 98549657

Lang Rd Centennial Park



The precision of the location of the services on this plan varies depending on the source and method of capture. This plan should be used as a guide only. This plan shows only Sydney Trains electrical cables and tunnels located outside of the rail corridor.



Greyscale basemaps sourced from $\underline{\mathsf{OpenStreetMaps}}$

LEGEND:





Affected DBYD Work Area



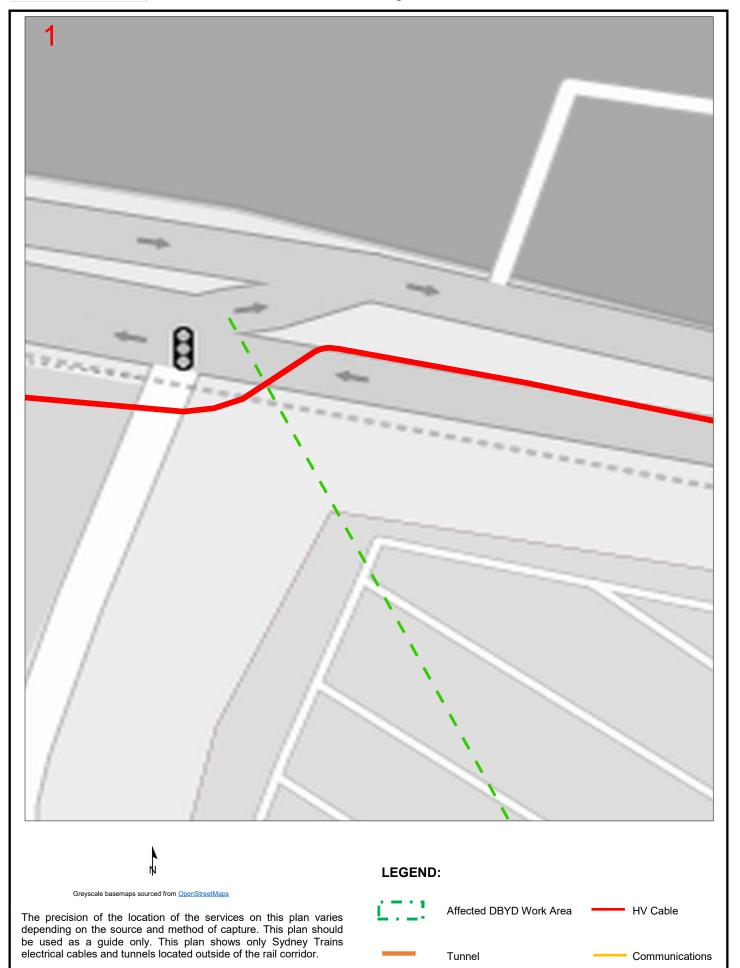




Map 1

Sequence No: 98549657

Lang Rd Centennial Park





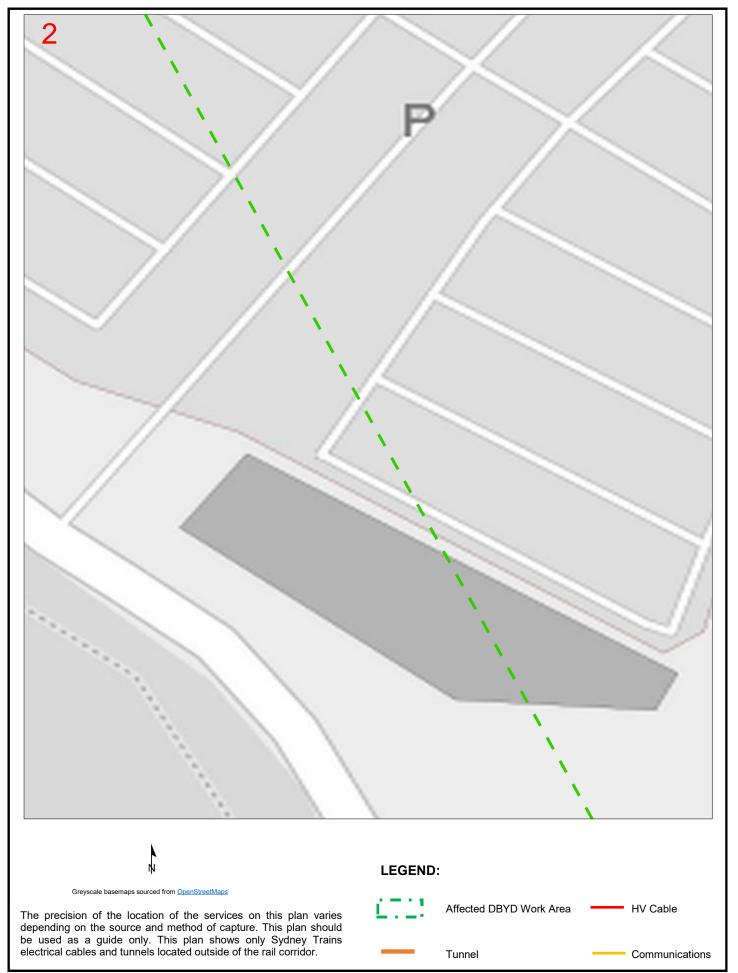




Map 2

Sequence No: 98549657

Lang Rd Centennial Park









Map 3

Sequence No: 98549657

Lang Rd Centennial Park





